Periodica Polytechnica Architecture, 49(2), pp. 126–134, 2018

Notes on the 14th-century Ya'qubiyya Complex in Tlemcen, Algeria

Péter T. Nagy^{1*}

- ¹ Khalili Research Centre, University of Oxford, Wolfson College, Linton Road, OX2 6UD, Oxford, UK
- * Corresponding author, e-mail: peter.nagy@orinst.ox.ac.uk

Received: 18 June 2018, Accepted: 12 September 2018, Published online: 27 November 2018

Abstract

This paper discusses the Islamic funerary complex in central Tlemcen, Algeria, built in 1362–1363, recorded in historical sources as "the Ya'qubiyya", and today known by the name of Sidi Ibrahim al-Masmudi. During the late middle ages, the north-west corner of Africa was shared between two related Berber dynasties, the Marinids of Fez (Morocco) and the Zayyanids of Tlemcen, who were in constant conflict with one another. The Ya'qubiyya complex was erected by the Zayyanid sultan Abu Hammu Musa II (r. 1359–1389) to commemorate his father and two of his uncles, who were praised in coeval sources as heroes of the war against the Marinids. In this article, I shall describe how the Ya'qubiyya was discovered in the 19th century, study the relevant sources in Arabic, discuss the extant buildings indicating their original parts, and touch upon the complex's relations with other sites in the region. I shall conclude that, although the Ya'qubiyya commemorated members of the Zayyanid family who had fought successfully against the Marinids, its basic concept was adopted from the earlier shrine of the Marinid dynasty at Shalla (Rabat-Salé, Morocco).

Keywords

Islamic architecture, Maghrib, funerary complex, Tlemcen (Algeria), Zayyanid dynasty (1236-1556)

1 Introduction

The French army marched into Algiers, the capital of the Ottoman regency in Algeria, on 5 July 1830. Their military campaign including massacres of people and plundering of cities continued until 1847, when the self-declared "caliph" of the resistance against the foreign invasion, 'Abd al-Qadir, eventually surrendered. No sooner was French control established over northern Algeria than scientists, historians, archaeologists, Arabists, and architects arrived, and began the systematic exploration of the country, including its architectural heritage. Though they were initially keen to find the majestic Roman monuments scattered around in North Africa, their investigations soon tended to focus equally on the medieval Islamic monuments. This was particularly the case with Tlemcen in western Algeria, once the capital of the Zayyanid (also known as "'Abd al-Wadid") dynasty (1236-1556), where the French invested considerable research (Oulebsir, 1994; Charpentier et al., 2011).

1 In this article, I give dates according to the Gregorian calendar, but when sources mention Islamic dates, those are marked with "AH" and converted to their Gregorian equivalent ("AD").

The study of the Islamic monuments of Tlemcen was initiated by the French Arabist and Hebraist Jean-Joseph-Léandre Bargès (1810-1896). He discovered two manuscripts on the history of the Zayyanid dynasty, from which he learnt about the existence of a certain Ya'qubiyya madrasa (Bargès, 1859: pp. 334-337), and which claimed this to be the place where the sultan Abu Hammu Musa II had buried his father, Abu Ya'qub, and two of his uncles, Abu Sa'id and Abu Thabit, in 1362. Nonetheless, Bargès was unable to identify the building during his visit to Tlemcen in 1846, mainly because the name "Ya'qubiyya" that appeared in his sources had long been forgotten. It was another eminent Arabist and colonial officer, Charles Brosselard (1816-1889), who securely identified the Ya'qubiyya complex with the mosque and mausoleum then known as "Sidi Ibrahim al-Masmudi" in central Tlemcen (Figs. 1-3). He discovered the existence of three royal burial sites of the Zayyanid dynasty: the garden of the "Old Palace", succeeded briefly by the Ya'qubiyya, and then by another cemetery to the east of Tlemcen. Brosselard excavated at all three sites in search

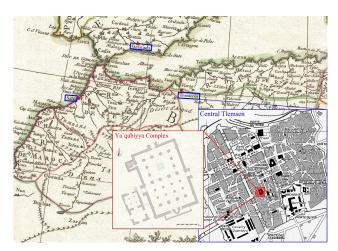


Fig. 1 Map of the Western Maghrib (today Morocco and Algeria) and southern Spain by Rigobert Bonne, 1771 (detail); map of central Tlemcen, 1942/1943, Source: University of Texas Libraries; site plan of the Ya'qubiyya complex, Source: author (2017).



Fig. 2 Mosque of the Ya'qubiyya complex, view of the prayer hall from the minaret, Source: author (2017).



Fig. 3 Mausoleum of the Ya'qubiyya complex, general view from the minaret, Source: author (2017).

of tombstones, analyzed the material remains against what he learnt from the historical sources, and published the epitaphs in a seminal monograph (Brosselard, 1876).

Whereas Brosselard's meticulous study of the epitaphs remains invaluable today, this paper, unlike his publication, focuses on the history and architecture of the Ya'qubiyya complex. I shall introduce the historical context and written sources for the site, discuss its original form and decoration, present its wider context of funerary architecture in the region, and conclude with the concept behind its establishment. Georges Marçais (1876-1972), the declared "king of Maghribi architecture" (Hillenbrand, 2012: p. 9), once claimed that the Ya'qubiyya "follows a practice for which Egypt offers many examples", and he mentioned two 15th-century funerary complexes in Cairo (Marçais and Marçais, 1903: p. 302). Pace Marçais, I shall argue that the Ya'qubiyya was conceptually related to the two coeval funerary complexes in the region, the Rauda of the Alhambra (Granada) in Spain, and the shrine at Shalla (Rabat-Salé) in Morocco (for their locations, see Fig. 1).

2 Establishing the Ya'qubiyya

During the 14th century, the Zayyanid sultans struggled hard to maintain their independence from the Marinid state of Morocco. Most notable, even though unsuccessful, was the eight-year-long Marinid siege of Tlemcen between 1299 and 1307. After a second attempt, the Marinid sultan Abu al-Hasan (r. 1331-1351) eventually occupied Tlemcen in April 1337, and he decided to erect a splendid funerary complex for the saint Abu Madyan Shu'ayb (d. 1197) (Tuil Leonetti, 2015; Charpentier, 2018: pp. 90-98; 131-133). The first Marinid rule over Tlemcen lasted for just over a decade until two brothers of the Zayyanid family, Abu Sa'id and Abu Thabit, gained independence in 1348, and ruled together until 1352. Then the Marinid sultan Abu 'Inan (r. 1351-1358) reconquered Tlemcen and erected a complex for the saint Sidi al-Halawi in 1353 (Charpentier, 2018: pp. 98-106). Notably, these Marinid monuments would commemorate not only the pious saints buried there, but also the names of the Marinid sultans who claimed to be the rightful leaders of the western Islamic world. In turn, the Zayyanids strived to demonstrate their strength and independence, a situation that would foster their investment in architectural patronage. Soon after Abu Hammu Musa II managed to re-establish the Zayyanid state, however briefly, in 1359, he founded the Ya'qubiyya complex during the relatively stable period of the early 1360s. Then, in 1389, he was dethroned by his

son, Abu Tashfin, who came into power with the support of a Marinid army. Consequently, the Marinids would retain their control over Tlemcen until 1424 (Abun-Nasr, 1987: pp. 134–143; Marçais, 1960).

There are three contemporary sources regarding the foundation of the Yaʻqubiyya: two passages in a chronicle and one endowment certificate (*hubus*). The chronicle was written by the historian Yahya ibn Khaldun (d. 1379), who served at the court of Abu Hammu Musa II, which suggests that he had first-hand information on the described events. The first relevant passage is recorded from the year 763AH (1361–1362AD):

"In early Sha'ban [763AH] (end of May 1362AD), the father of the caliph [Abu Hammu Musa II], the lord Abu Ya'qub [...], died in the city of Algiers [...]. His funeral procession came to the noble capital, and the *imam* [Abu Hammu Musa II] received it with honor at the end of the above-mentioned month. He went in the [procession] on foot, and – wishing to be close to his grave – buried him in a cemetery at the Ilan Gate. After that, he transferred two brothers [of Abu Ya'qub], the sultans Abu Sa'id and Abu Thabit [...], from their burial place at al-'Ubbad to [Abu Ya'qub's] vicinity. Then he began to build a *madrasa* and a *zawiya* above their graves and created endowments and salaries [for the people serving] there." (Ibn Khaldun, 2007: pp. 227–228).

This text tells us that the sultan Abu Hammu Musa II first buried his father, Abu Yaʻqub, near the Ilan Gate of Tlemcen, then transferred two of his uncles, Abu Saʻid and Abu Thabit, to the same burial ground, and finally established an ensemble of buildings above their graves. Although it mentions only a *madrasa* (college) and a *zawiya* (convent), the same chronicle also refers elsewhere to the "noble tomb (*darih*)" of Abu Yaʻqub.²

From the year 765AH (1363–1364 AD), Yahya ibn Khaldun once again highlights the munificent endowments made for the Ya'qubiyya madrasa, to which the renowned scholar al-Sharif al-Tilimsani (d. 1369) was appointed as professor. He was esteemed to be one of the brightest jurisprudents of his age and said to have excelled in a number of other sciences including astronomy, philosophy, theology,

mysticism, and mathematics. He lived mainly in Tlemcen until the city was occupied in 1352 by the Marinid sultan Abu 'Inan, who chose al-Sharif al-Tilimsani to be a member of his royal academic council and deported him to his capital, Fez. He later returned to Tlemcen on the invitation of Abu Hammu Musa II, who married one of his daughters, appointed him as his counsellor, and built the Yaʻqubiyya madrasa for him.³ The inaugural lecture took place on 5 Safar 765AH/ 13 November 1363AD, attended by the sultan himself (Ibn Khaldun, 2007: pp. 283–284).

The endowment certificate of the Ya'qubiyya complex is carved on a fragmented pair of marble slabs. It enumerates the properties - including mills, shops, bakeries, a bathhouse, an inn, and an olive grove – whose incomes were allotted to "the blessed zawiya that stands at the tomb", in order to provide maintenance and salaries "to the teachers of the science, the students, an imam (prayer leader) and a mu'adhdhin (who calls for prayer)" in perpetuity.4 The text mentions three buildings, a tomb, a zawiya and a mosque, but since it also refers to teachers and students, it confirms that the Ya'qubiyya originally included a madrasa as well. The end of the inscription is unfortunately illegible, but Brosselard could decipher two dates, 763AH/1361-62AD and [7]65AH/1363-64AD, which should refer, respectively, to establishing the Ya'qubiyya and to creating the endowment.

Although the Ya'qubiyya was built for Abu Ya'qub, Abu Thabit and Abu Sa'id, their actual graves are only known from the written sources. When Brosselard excavated at the site, he was unable to find their tombstones, but only those belonging to later Zayyanid princesses and princes (Brosselard, 1876: pp. 21-43). The 17th-century hagiographer Ibn Maryam adds that the saint and scholar Ibrahim al-Masmudi (d. 1401) was buried in the "mausoleum (rawda) of the Zayyanid family" (Ibn Maryam, 1908: p. 66). Consequently, the site changed its name into "Sidi Ibrahim al-Masmudi", and the memory of Abu Ya'qub, Abu Thabit and Abu Sa'id eventually faded from public memory. This is hardly surprising since the Marinids took over Tlemcen soon after completing the Ya'qubiyya, and they were, understandably, averse to cultivate the memory of the Zayyanids.

² Ibn Khaldun (2007): p. 242. See also the similar account by the 15th-century court historian and poet of the Zayyanids, al-Tanasi (1985): pp. 179–180.

³ For al-Sharif al-Tilimsani, see al-Tinbukti (1989): pp. 430–441; Ibn Maryam (1908): pp. 164–177; Bencheneb (1997).

⁴ This inscription was first published by Brosselard although mistakenly attributed to a different building; Brosselard (1859): pp. 169–170; cf. Marçais and Marçais (1903): pp. 302–303; Marçais (1906): nos. 4–5.

3 The Ya'qubiyya then and today

As the written sources demonstrate, the Ya'qubiyya originally comprised four main buildings: a mosque, a mausoleum, a madrasa, and a zawiya, but only the first two survive today. Bargès recorded the vestiges of a portal near the existing buildings (without identifying the site) in the mid-19th century (Bargès, 1859: pp. 391-392), and later research concluded that it was part of the Ya'qubiyya complex, most probably the gate of the madrasa (Marçais and Marçais, 1903: p. 303). In addition, an archival map of Tlemcen, made in 1847, records a rectangular building on the eastern side of the mosque, encompassing a central courtyard (Fig. 4, Charpentier et al., 2011: no. 3.13). Although these structures have not survived, the evidence available today indicates that the ensemble was originally larger, comprising several freestanding buildings.

The extent mosque follows a rectangular plan c. 21 m \times c. 31 m, with three projecting portals and a square minaret attached to it near the northwest corner (Figs. 2, 5). It encompasses a roughly square courtyard with a fountain in the middle, and a prayer hall of five aisles and one transverse aisle in front of the *mihrab* (prayer niche). The aisles are separated by rectangular, T-shaped, or cross-shaped pillars supporting slightly pointed horseshoe arches. There are two openings on either side of the *mihrab*:

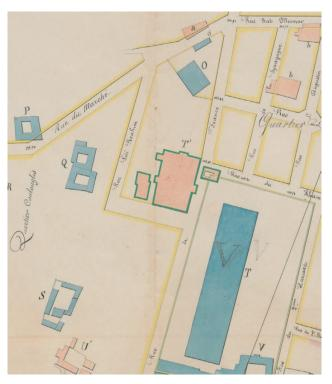


Fig. 4 Map of Tlemcen with the Ya'qubiyya complex (T'), 1847, detail, Source: Service historiques de la défense, Archives du Génie.

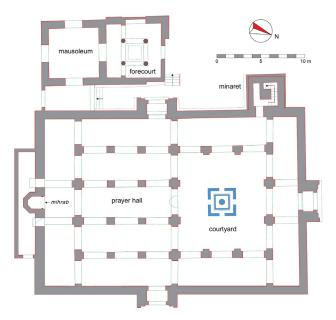


Fig. 5 Site plan of the mosque and mausoleum of the Ya'qubiyya complex, Source: author (2017).

the one on the right is occupied by the minbar (preacher's pulpit) that can be rolled out on wheels for the Friday sermon, and the one on the left leads to the room of the imam. However, according to 19th- and 20th-century site plans and descriptions of the building, this room did not exist at that time (Marçais and Marçais, 1903: pp. 304-305). A similar problem concerns the stucco-work decoration around the mihrab, composed of inscriptions, geometric and floral motifs (Fig. 6). Suspiciously, the stucco-work appears flawlessly intact but somewhat incomplete, featuring stylistic elements alien to the Zayyanid period, and inscriptions repeating the so-called "Nasrid motto", "there is no victor but God", that was mainly used in 14th-century Granada.5 Indeed, earlier scholars recorded that the arch of the mihrab was surrounded by tiles from the Ottoman period (Fig. 7), which are now replaced with the stuccowork (Marçais and Marçais, 1903: pp. 305-306; Lafer). Since an inscription inside the mihrab reveals that the "restoration" was completed in 2003, it appears that this part of the mosque was partially rebuilt and completely redecorated at that time.

The mausoleum is located in a separate building, c. $7.50 \text{ m} \times \text{c.} 14.50 \text{ m}$, on the west side of the mosque, and preceded by a square forecourt with four columns supporting horse-shoe arches (Figs. 3, 5). The domed chamber is entered from the forecourt through a large opening in the form of a horseshoe arch, which is repeated on all

⁵ On the Nasrid motto, see Puerta Vílchez (2011): pp. 19-23.



Fig. 6 Mihrab of the mosque of the Ya'qubiyya complex with stucco decoration, Source: author (2017).




Fig. 7 Mihrab of the mosque of the Yaʻqubiyya complex with tile decoration, c. 1973 (Bourouiba 1973: plate LXII/3).

four walls of the mausoleum. Today the openings are fitted with wooden screens with polychrome windows and doors (Fig. 8). The earlier photos and site plans of the mausoleum, however, differ from the current layout in that they show three of the arches blind (Fig. 9, Marçais and Marçais, 1903: pp. 306–309). Whether those walls filling the arches were original parts of the building or added later is difficult to say, but the earlier studies did not note any structural discrepancy in the building. Given the extent of the recent "restorations", it seems likely that the demolished walls within the arches were original.



Fig. 8 Mausoleum of the Ya'qubiyya complex, inner view of the north wall, Source: author (2017).



Fig. 9 Mausoleum of the Yaʻqubiyya complex, inner view of the south wall, c. 1973 (Bourouiba 1973: plate LXVII/2).

Even more problematic is the decoration inside the mausoleum, especially in its current form *vis-à-vis* an elevation drawn in 1873 (Fig. 10). The lower parts of the walls are covered with a tile mosaic (*zillij*) dado typical of Maghribi architecture. The upper parts of the walls feature stuccowork with geometric patterns, floral motives and inscriptions, some of which have been restored since the 19th-century drawing. Be that as it may, the splendid




Fig. 10 Cross-section of the mausoleum of the Ya'qubiyya complex, Édouard Danjoy, 1873, Source: Ministère de la Culture, Médiathèque de l'Architecture et du Patrimoine, Dist. RMN-Grand Palais / photo by MAP.



Fig. 11 Dome of the mausoleum of the Ya'qubiyya complex, inner view, Source: author (2017).

muqarnas (stalactite) dome covering the mausoleum today (Fig. 11) is striking, especially as the 19th-century elevation, in agreement with all descriptions of this building, shows a plain octagonal dome (Marçais and Marçais, 1903: p. 309; Marçais, 1954: p. 301; Bourouiba, 1973: p. 130). What makes the present dome particularly odd is not only its pristine state, but also that many of its prismatic elements appear to be unfinished. In addition, some of its decorative and epigraphic motifs are identical to those around the mihrab of the mosque, not to mention that an inscription repeating the "Nasrid motto" runs around its octagonal base. Therefore, this mugarnas dome must be ascribed to the recent "restorations" of the Ya'qubiyya.

4 Contextualizing the Ya'qubiyya

Although the Zayyanids were active patrons of architecture, funerary complex, as a building type, was virtually absent among their monuments before the Ya'qubiyya. Nonetheless, several scholars have remarked that the mosque in the Ya'qubiyya imitates the layout of the two mosques in the Marinid funerary complexes of Tlemcen, built for Abu Madyan (1339) and Sidi al-Halawi (1353).6 Also, the mausoleum in the Ya'qubiyya – especially if its side-walls were, as argued above, closed - follows the same layout as the mausoleum of Abu Madyan (Fig. 12). The three ensembles included the same basic functions, and it thus seems that the architects of Abu Hammu Musa II simply took the readily available complexes of Abu Madyan and Sidi al-Halawi as architectural models for the Ya'qubiyya. Less clear is why the sultan decided to commemorate his father and uncles within such a royal funerary complex, a choice which, however, fits well into the larger context of architectural patronage in the region.

Most relevant, in this respect, is the Marinid shrine at Shalla (Rabat), which was probably the earliest funerary complex built for a ruling dynasty in the far west of the Islamic world. The Marinid sultans were buried there since 1286, though the main phase of construction – probably with the participation of an atelier from Tlemcen took place between 1331 and 1358 under the patronage of Abu al-Hasan and Abu 'Inan (Fig. 13).7 Most importantly, Shalla set a precedent for commemorating deceased rulers within a funerary complex, and all subsequent dynasties in the region would establish similar ensembles. One early example of adopting this concept materialized in the Rauda of the Alhambra, the funerary complex of the Nasrid dynasty of Granada. As I argue elsewhere in detail, this complex was built between 1364 and 1370 upon the suggestion of the Nasrid vizier Ibn al-Khatib (d. 1375), following his personal experience at Shalla (Nagy, forthcoming).

The Ya'qubiyya was erected during the war between the Marinids and the Zayyanids, and the sources also hint that the site should be interpreted in that context. The three brothers buried there, Abu Sa'id, Abu Thabit, and Abu Ya'qub, are presented in the chronicles as dynastic heroes of the Zayyanid-Marinid war. In 1348, when Tlemcen had been under Marinid rule for over a decade, a civil war erupted between the sultan Abu al-Hasan and his son, Abu 'Inan, creating the opportunity for Abu Sa'id and Abu Thabit to

⁶ For the discussion of these mosques, see Duthoit (1873): p. 318; Marçais and Marçais, (1903): pp. 285-286; 304; Marçais (1954): pp. 276-278; Bourouiba (1986): pp. 40-41; Charpentier (2014): p. 89; see also Charpentier (2018): p. 113.

⁷ See Nagy (2014); Ettahiri and Tuil Leonetti (2014); Charpentier (2014); Martínez Núñez et al. (2016).

Fig. 12 Site plan of the mausoleum of Abu Madyan, al-'Ubbad (Tlemcen), Source: author (2017).



Fig. 13 Funerary complex of the Marinid dynasty at Shalla, general view, Source: author (2018).

return from exile to Tlemcen and restore the Zayyanid state. They ruled together until the second Marinid conquest in 1352, and they both died on the battlefield. The third brother, Abu Ya'qub, was unconcerned with dynastic leadership, but was remembered as the "ascetic of the noble dynasty" (Ibn Khaldun, 2007: p. 45). He lived for a while in al-Andalus to participate in defending the territories of Islam, but then moved back to the Zayyanid state and retired to ascetic life, emerging only to take part in the wars for retaking Tlemcen in 1359 (Ibn Khaldun, 2007: pp. 48; 53–76).

Yahya ibn Khaldun's chronicle recounts the funeral of Abu Ya'qub, and quotes some of the poems recited at the ceremony. As the genre dictates, these poems are little but pompous praise of Abu Ya'qub, and yet they also indicate how people were meant to remember the deceased. The first

poem is said to have been written by the sultan Abu Hammu Musa II himself, and includes the following lines:

"The lions surrender, and the kings fear him, how many are the people who obey and follow him, and how long did the troops march behind him! He frightens the courageous but is never frightened." (Ibn Khaldun, 2007: p. 231).

These lines, unlike other parts of the poem on the sultan's grief and Abu Ya'qub's piety, highlight the alleged military achievements of the Zayyanids. The second poem recited at the funeral by a certain Muhammad ibn Yusuf al-Qaysi al-Andalusi reflects on the same topics, mentioning Abu Ya'qub as "the one whose sword is served by the army of death / who destroyed an army at a crucial moment of destiny" (Ibn Khaldun, 2007: p. 235). The third poem, written by a certain Abu Abdallah al-Tilasi, focuses more on the figure of Abu Hammu Musa II:

"Oh, my lord, Musa, who is of good fortune, who overcame tyranny with his plentiful armies. [...] Oh you, the king whose time has arrived, and whose banners are victorious, The Lord of the throne salutes what you bestowed in terms of order and investiture in the two Maghribs." (Ibn Khaldun, 2007: pp. 240–241).

All the verses quoted above allude to Zayyanid victories, which could only have occurred during their fight for independence from the Marinids.

An additional piece of evidence may shed further light on the ideological concept behind establishing the Yaʻqubiyya. As mentioned above, in the 19th century Bargès described a ruinous portal that belonged to the same complex, probably to the *madrasa* (Bargès, 1859: pp. 391–392; Marçais and Marçais, 1903: p. 303). Bargès also quoted the Quranic text that he could read on the vestiges of the portal:

"We have given you a clear victory, / that God may forgive you your past sin and your sin which is to come, and that He may complete His blessing to you and guide you on a straight path, / and that God may help you with mighty help."

(The Qur'ān, 2007: chapter 48, verses 1–3)

This passage of the Quran is likely to be a further reference to the historical context in which the Ya'qubiyya

was built, namely, the Zayyanids' victory against the Marinids. At any event, it emerges from the above discussion that the Ya'qubiyya complex was meant to commemorate the praiseworthy leaders of the Zayyanid dynasty and their alleged great victories, right after they had gained independence from the Marinids in 1359. It thus seems that one of the means of representing independence was to establish a royal funerary complex comparable with that of the Marinids at Shalla.

5 Conclusions

As seen today, the Ya'qubiyya complex retains little of its original appearance: some of the buildings have not survived, and the recent "restorations" are intended to lend unauthentic historical and artistic value to the site. Nonetheless, the extant structures provide ample evidence to argue that they followed the architecture of the two Marinid ensembles, those of Abu Madyan and Sidi al-Halawi, in Tlemcen, whereas the concept of a royal funerary complex seems to have derived from the Marinid shrine at Shalla. One may even propose that the idea of establishing the Ya'qubiyya was promoted by the sultan's close associate and counsellor, al-Sharif al-Tilimsani, who had previously lived at the Marinid court and must have known about Shalla, and who then became the first professor of the Ya'qubiyya madrasa. Be that as it may, the three Muslim dynasties in the

References

Abun-Nasr, J. M. (1987) "A History of the Maghrib in the Islamic Period", Cambridge University Press, Cambridge, UK.

 $https:/\!/doi.org/10.1017\!/CBO9780511608100$

Bargès, J.J.L. (1859) "Tlemcen, ancienne capitale du royaume de ce nom, sa topographie, son histoire, description de ses principaux monuments, anecdotes, légendes et récits divers: Souvenirs d'un voyage", (Tlemcen, the ancient capital of the kingdom with this name, its topography, history, description of its main monuments, anecdotes, legends and various stories: Memories of a journey) Benjamin Duprat, Challamel Ainé, Paris, France. (in French)

Bencheneb, H. (1997) "al-Sharīf al-Tilimsānī", In: Encyclopaedia of Islam, vol. 9, 2nd ed., Brill, Leiden, the Netherlands, pp. 343–348.

Bourouiba, R. (1973) "L'Art religieux en Algérie", (Religious art in Algeria) S.N.E.D, Algiers, Algeria. (in French)

Bourouiba, R. (1986) "Apports de l'Algérie à l'architecture religieuse arabo-islamique", (The contribution of Algeria to Arab–Islamic religious architecture) Algiers, Algeria (in French)

Brosselard, C. (1859) "Les inscriptions arabes de Tlemcen, III–IV", (The Arabic inscriptions of Tlemcen, III–IV) Revue africaine, 3(15), pp. 160–172. [online] Available at: http://gallica.bnf.fr/ark:/12148/bpt6k5689351s?rk=21459;2 [Accessed: 27th April 2017] (in French)

far west of the Islamic world, the Marinids, Zayyanids and Nasrids, patronized the same basic form of royal funerary architecture in the 14th century, which strongly suggests that these sites ought to be discussed as a single phenomenon.⁹ The Ya'qubiyya, similarly to the two other sites, was meant to commemorate members of the ruling family and their military achievements, and, in that manner, to enhance the independence and legitimacy of the dynasty. Conversely, it seems to have failed in its initial purpose: the Zayyanids soon lost their independence, the sultans starting with Abu Hammu Musa II were buried elsewhere, and the site eventually became known by the name of Sidi Ibrahim al-Masmudi.

Acknowledgement

This project was supported by The Barakat Trust. I am most grateful to Dr Robert P. Parks for his help with obtaining a visa to Algeria, to Monsieur Brahim Chennoufi (Responsable des Sites et Musées de Tlemcen) for authorising my fieldwork, and to Professor Mohamed Rabah Fissa for providing immense and invaluable assistance during my research in Tlemcen. In addition, I am indebted to Professor Jonathan Bloom, Professor Jeremy Johns, and Dr Umberto Bongianino for their insightful comments on this paper.

9 See also Charpentier (2018): pp. 113-114.

Brosselard, C. (1876) "Mémoire épigraphique et historique sur les tombeaux des émirs beni-zeiyan", (Epigraphic and historical sources for the tombs of the Zayyanid dynasty) Imprimerie National, Paris, France. [online] Available at: https://archive.org/details/Brosselar dMemoireEpigraphiqueEtHistoriqueSurLesTombeauxDesEmirsB eniZeiyan1876 [Accessed: 27th April 2017] (in French)

Charpentier, A. (2014) "Un atelier voyageur, signe d'échanges entre monde 'abd al-wādide et mérinide", (A travelling workshop as a sign of exchange between the 'Abd al-Wadid and Marinid realms) RM2E - Revue de la Méditerranée, 1(2), pp. 85–104. [online] Available at: http://www.revuedelamediterranee.org/index_htm_files/Charpentier_2014-I-2.pdf [Accessed: 27th April 2017] (in French)

Charpentier, A. (2018) "Tlemcen médiévale: Urbanisme, architecture et arts", (Medieval Tlemcen: Urbanism, architecture and arts) Éditions de Boccard, Paris, France. (in French)

Charpentier, A., Terrasse, M., Negadi, S. M. (2011) "L'image du Tlemcen dans les archives françaises: Catalogue de l'exposition Tlemcen – 2011", (The image of Tlemcen in French archives: Exhibition catalogue from Tlemcen, 2011) Centre Culturel Française de Tlemcen, Tlemcen, Algeria. (in French)

- Duthoit, E. (1873) "Rapport sur une mission scientifique en Algérie", (Report on a scientific mission to Algeria) Archives des missions scientifiques et littéraires, 3(1), pp. 305–326. [online] Available at: http://gallica.bnf.fr/ark:/12148/bpt6k57243275/f115.image [Accessed: 27th April 2017] (in French)
- Ettahiri, A. S., Tuil Leonetti, B. (2014) "Chella, de la nécropole mérinide au royaume des djinns", (Shalla, from the Marinid necropolis to the kingdom of *jinns*) In: Lintz, Y., Déléry, C., Tuil Leonetti, B. (eds.) Maroc médiéval: Un empire de l'Afrique à l'Espagne, (Medieval Morocco. An empire from Africa to Spain) Louvre, Paris, France, pp. 502–505 (in French)
- Hillenbrand, R. (2012) "Oleg Grabar: The scholarly legacy", Journal of Art Historiography, (6), pp. 1–35. [online] Available at: https://arthistoriography.files.wordpress.com/2012/05/hillenbrand.pdf [Accessed: 27th April 2017]
- Ibn Khaldun, A. Z. Y. (1904) "Bughyat al-ruwwad fi dhikr al-muluk min Bani 'Abd al-Wad", (The explorers' desire in recounting the rulers of the 'Abd al-Wadid dynasty) vol. 1, Alfred Bel ed., Imprimerie Orientale Pierre Fontana, Algiers, Algeria. (in Arabic)
- Ibn Khaldun, A. Z. Y. (2007) "Bughyat al-ruwwad fi dhikr al-muluk min Bani 'Abd al-Wad", (The explorers' desire in recounting the rulers of the 'Abd al-Wadid dynasty) vol. 2, Buzayyani al-Darraji ed., Dar al-Amal, Algiers, Algeria. (in Arabic)
- Ibn Maryam, A. 'A. M. (1908) "al-Bustan fi dhikr al-awliya' wa-l-'ulama' bi-Tilimsan", (The orchard of biographies of the saints and the scholars in Tlemcen) al-Matba'a al-Tha'alibiyya, Algiers, Algeria. (in Arabic)
- Lafer, A. "Sidi Brahim Mosque", In: Discover Islamic Art, Museum With No Frontiers. [online] Available at: http://www.discoverislamicart.org/database_item.php?id=monument;ISL;dz;Mon01;25;en [Accessed: 27th April 2017]
- Marçais, G. (1954) "L'architecture musulmane d'occident: Tunisie, Algérie, Maroc, Espagne et Sicile", (Muslim architecture in the Maghrib: Tunisia, Algeria, Morocco, Spain and Sicily) Arts et métiers graphiques, Paris, France. (in French)
- Marçais, G. (1960) "'Abd al-Wādids", In: Encyclopaedia of Islam, vol. 1, 2nd ed., Brill, Leiden, the Netherlands, pp. 92–94.
- Marçais, W. (1906) "Musée du Tlemcen", (Museum of Tlemcen) E. Leroux, Paris, France. (in French)
- Marçais, W., Marçais, G. (1903) "Les monuments arabes de Tlemcen", (The Arab monuments of Tlemcen) Albert Fontemoing, Paris, France. (in French)
 - https://doi.org/10.5479/sil.321525.39088000905562

- Nagy, P. T. (2014) "Sultans' Paradise: The Royal Necropolis of Shāla, Rabat", Al-Masāq: Journal of the Medieval Mediterranean, 26(2), pp. 132–146.
 - https://doi.org/10.1080/09503110.2014.915103
- Nagy, P. T. (forthcoming) "The Rauda of the Alhambra in the light of Maghribī–Andalusī relations", Al-Qanţara.
- Martínez Núñez, M. A., Cressier, P., Márquez Bueno, S., Gurriarán Daza, P. (2016) "La qubba funeraria del sultán Abū l-Ḥasan en Šālla (Rabat, Marruecos)", (The mausoleum of the sultan Abu al-Hasan in Shalla (Rabat, Morocco)) NORBA, Revista de Arte, 36, pp. 9–41. (in Spanish)
- Oulebsir, N. (1994) "La découverte des monuments de l'Algérie. Les missions d'Amable Ravoisié et d'Edmond Duthoit (1840–1880)", (Discovering the monuments of Tlemcen: The missions of Amable Ravoisié and Edmond Duthoit (1840–1880)) Revue des mondes musulmans et de la Méditerranée, 73–74, pp. 57–76. (in French) https://doi.org/10.3406/remmm.1994.1667
- Puerta Vílchez, J. M. (2011) "Reading the Alhambra: A visual guide to the Alhambra through its inscriptions", Patronato de la Alhambra y Generalife, Granada, Spain.
- "The Qur'ān" (2007), Translated into English by Alan Jones, Gibb Memorial Trust, Cambridge, UK.
- al-Tanasi, M. b. 'A. (1985) "Tarikh Bani Zayyan muluk Tilimsan: Muqtataf min Nazm al-durr wa-l-'iqyan fi bayan sharaf Bani Zayyan", (History of the Zayyanid dynasty: Extract from the book *Nazm al-durr wa-l-'iqyan fi bayan sharaf Bani Zayyan*), Mahmud Bu'ayyad ed., al-Maktaba al-Wataniyya al-Jaza'iriyya, Algiers, Algeria. (in Arabic)
- al-Tinbukti, A. B. (1989) "Nayl al-ibtihaj bi-tatriz al-dibaj", (The attainment of joy through embroidering on silk) al-Harama, 'A. ed., Kulliyyat al-Da'wa al-Islamiyya, Tripoli, Libya. (in Arabic)
- Tuil Leonetti, B. (2015) "Culte des saints et territoire: le cas de Abu Madyan à Tlemcen (VIe/XIIe–IXe/XVe siècle)", (Cults of saints and territory: The case of Abu Madyan in Tlemcen (6th/12th–9th/15th century)) In: Aillet, C., Tuil Leonetti, B. (eds.) Dynamiques religieuses et territoires du sacré au Maghreb médiéval: éléments d'enquête, (Religious dynamiques and sacred territories in the medieval Maghrib) Consejo Superior de Investigaciones Científicas, Madrid, Spain, pp. 209–251. (in French)